APPLICATION

Master Plan Amendment MPA#	
Zoning Map Amendment REZ# _	

PROPERTY LOCATION:	:		
APPLICANT			
Name: _			
Address:	- <u></u>		
PROPERTY OWNER:			
Name:			
Address:			
Interest in property:			
	Owner	Contract Purc	haser
	Developer	Lessee	Other
	some form of co	ompensation, do	authorized agent such as an attorney, a realtor, or other es this agent or the business in which they are employed
	Yes: If yes, p	provide proof of c	current City business license.
	No: If no. sa	aid agent shall of	otain a business license prior to filing application.
	N/A	na agorit oriali oli	tall a business notine prior to ming approach
	1B of the Zonir	ng Ordinance, he	pplied for this application is complete and accurate, and, creby grants permission to the City of Alexandria, Virginia, t of this application.
Print Name of Applicant or A	.gent		Signature
Mailing/Street Address			Telephone # Fax #
City and State	Zip Co	de	Date
	DO NOT W	VRITE IN THIS SF	PACE - OFFICE USE ONLY
Application Received:			Fee Paid: \$
Legal advertisement:			ACTION - CITY COLINCII :
ACTION - PLANNING COMM			

MPA #	
REZ #	

SUBJECT PROPERTY

Provide the following information for each property for which an amendment is being requested. (Attach separate sheets if needed.)

Address Tax Map - Block - Lot	Land Use Existing - Proposed	Master Plan Designation Existing - Proposed	Zoning Designation Existing - Proposed	Frontage (ft.) Land Area (acres)
1	hospital residenti	institutional residential		
2	hospital residentia	residential institutional		
3				
4				

PROPERTY OWNERSHIP

[] In	dividual Owner	[] Corporation or Partnership Owner	
Ident	ify each person or inc	dividual with ownership interest. If corporation	n or partnership owner, identify each person with
more	than 3% interest in s	such corporation or partnership.	
1.	Name:		Extent of Interest:
	Address:		
2.	Name:		Extent of Interest:
	Address:		
3.	Name:		Extent of Interest:
	Address:		
4 .	Name:		Extent of Interest:
	Address:		

MPA #	
REZ #	

JUSTIFICATION FOR AMENDMENT (attach separate sheets if needed)

1. Explain how and why any proposed amendment(s) to the Master Plan are desirable, beneficial to surrounding properties, in character with the applicable Small Area Plan and consistent with City policies:

2. Explain how and why the proposed amendment to the Zoning Map(s) is consistent with the proposed amendment to the Master Plan, or, if no amendment to the Master Plan is being requested, how the proposed zoning map amendment is consistent with the existing Master Plan:

3. Explain how the property proposed for reclassification will be served adequately by essential public facilities and services such as highways, streets, parking spaces, police and fire, drainage structures, refuse disposal, water and sewers, and schools.

4. If this application is for conditional zoning approval pursuant to Section 11-804 of the Zoning Ordinance, identify all proffered conditions that are to be considered part of this application (see Zoning Ordinance Section 11-804 for restrictions on conditional zoning):

4250 and 4320 Seminary Road Inova Alexandria Hospital

February 11, 2021

1. Explain how and why any proposed amendment(s) to the Master Plan are desirable, beneficial to surrounding properties, in character with the applicable Small Area Plan and consistent with City policies.

N/A. No Master Plan Amendment is being proposed.

2. Explain how and why the proposed amendment to the Zoning Map(s) is consistent with the proposed amendment to the Master Plan, or, if no amendment to the Master Plan is being requested, how the proposed zoning map amendment is consistent with the existing Master Plan:

The Applicant proposes a rezoning from R-8/R-20 (single family zones) to RB (townhouse zone). The Seminary Hill/Strawberry Hill Small Area Plan states, "The predominant land use [in the Plan area] is residential with a full range of housing types and densities." Similarly, the goals of the Plan are to "preserve the primarily residential Seminary Hill/Strawberry Hill area to protect its residential neighborhoods from incompatible intensive redevelopment of adjacent commercial and industrial parcels." The proposed rezoning to RB, which permits both townhouse and single family residential development, is in character with the surrounding residential properties, representative of the range of housing types and densities anticipated in the Plan area, and consistent with other nearby properties zoned RB.

3. Explain how the property proposed for reclassification will be served adequately by essential public facilities and services such as highways, streets, parking spaces, police and fire, drainage structures, refuse disposal, water and sewers, and schools.

The proposed rezoning of the existing hospital property will facilitate the removal of the existing hospital and redevelopment consistent with the RB zone. The Property is adequately served by public infrastructure. Preliminary analyses show that the residential density permitted through the rezoning will reduce impacts on traffic and sanitary sewer capacity compared to the existing hospital. Future redevelopment consistent with the RB zoning will be designed to meet current stormwater management requirements, which are much more stringent than when the hospital and subsequent additions were built. New streets, parking, and fire access will be provided with any future redevelopment plan and will be designed to meet all applicable City standards. The hospital will remain on the Property until approximately 2028 when the new hospital at Landmark Mall is completed. As such, any additional student generation would not be realized until the construction of the new residential development is complete (approximately two years after 2028) and can be accommodated at that time through renovated and planned school facilities in the West End.

4. If this application is for conditional zoning approval pursuant to Section 11-804 of the Zoning Ordinance, identify all proffered conditions that are to be considered part of this application (see Zoning Ordinance Section 11-804 for restrictions on conditional zoning):

N/A



INOVA Health Care Services 8110 Gatehouse Road Suite 200E. Falls Church, Virginia 22042

Karl Moritz 301 King Street City Hall, Room 2100 Alexandria, Virginia 22314

Re: Consent/Authorization to File a Rezoning Application 4250 and 4320 Seminary Road

Tax Map ID #031.03-01-16 and 039.02-04-11

Dear Mr. Moritz:

INOVA Health Care Services, as the owner of the above-referenced Property, hereby consents to the filing of a Rezoning Application on the Property.

INOVA Health Care Services, hereby authorizes Walsh, Colucci, Lubeley & Walsh, P.C. to act as agent on its behalf for the filing of and representation associated with a Rezoning Application on the Property.

OWNERSHIP AND DISCLOSURE STATEMENT

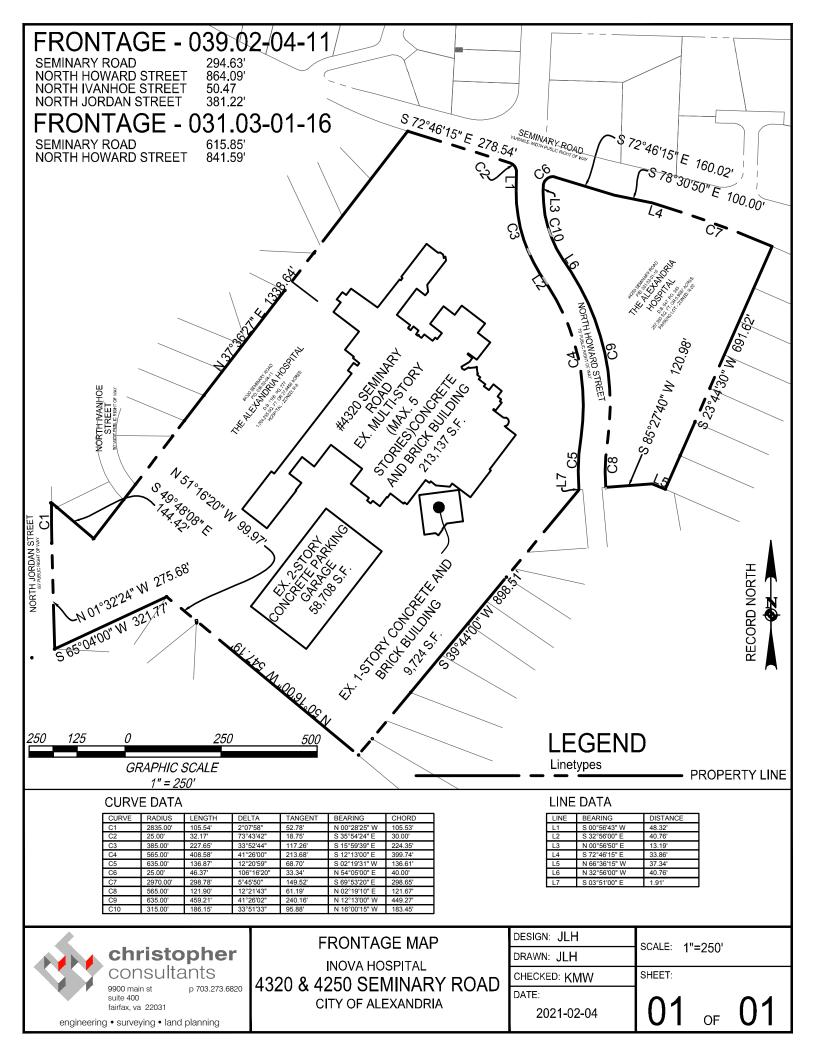
Use additional sheets if necessary

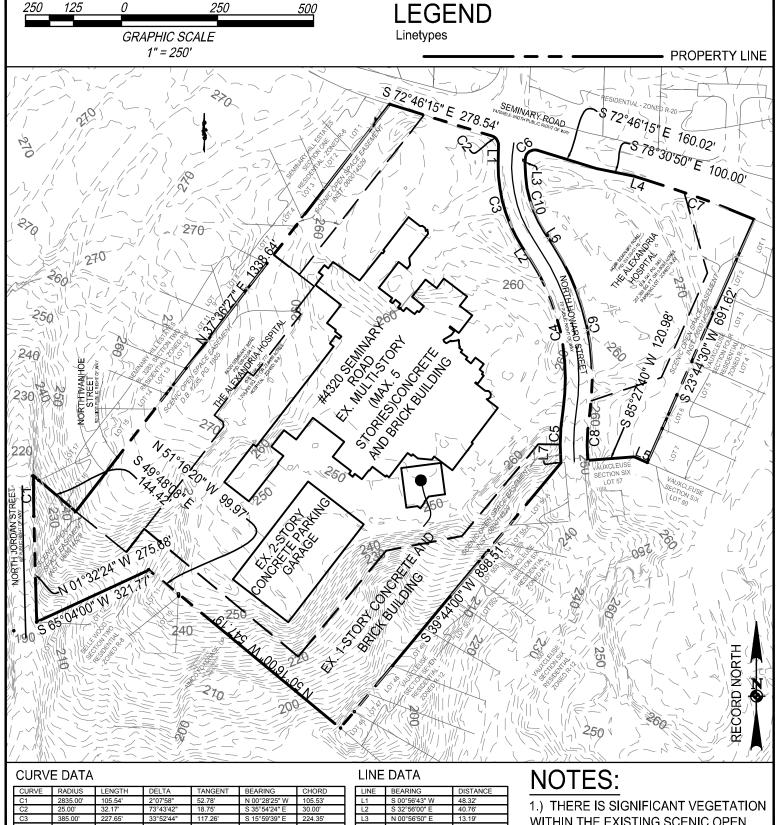
Name	Address	Percent of Ownership
	7.00.000	
profit corporation, the sole	member is Inova Health System F	oundation. Inova Health Care Serv
wner of Inova Alexandria H		
Iterest in the property located a nless the entity is a corporation ercent. The term ownership inte	ddress and percent of ownership of an table 1. 4250 and 4320 Seminary or partnership, in which case identify earest shall include any legal or equitable nich is the subject of the application.	Road (address), ach owner of more than three
Name	Address	Percent of Ownership
Same as above.		
in ownership interest in the appl	onships. Each person or entity indicate icant or in the subject property are req	uire to disclose any business or
an ownership interest in the appl financial relationship, as defined application, or within the 12-mont the Alexandria City Council, Plar Architectural Review. All fields in relationships please indicated For a list of current council, cor	icant or in the subject property are req by <u>Section 11-350 of the Zoning Ordir</u> h period prior to the submission of this nning Commission, Board of Zoning Ap must be filled out completely. Do no each person or entity and "None" i	uire to disclose any business or nance, existing at the time of this application with any member of opeals or either Boards of the leave blank. (If there are non the corresponding fields).
an ownership interest in the applinancial relationship, as defined application, or within the 12-mont the Alexandria City Council, Plar Architectural Review. All fields relationships please indicated	icant or in the subject property are req by Section 11-350 of the Zoning Ordin h period prior to the submission of this ning Commission, Board of Zoning Apmust be filled out completely. Do no each person or entity and "None" immission and board members, as we here. Relationship as defined by	uire to disclose any business or nance, existing at the time of this application with any member of opeals or either Boards of ot leave blank. (If there are no n the corresponding fields). ell as the definition of business Member of the Approving
an ownership interest in the applinancial relationship, as defined application, or within the 12-mont the Alexandria City Council, Plar Architectural Review. All fields relationships please indicated for a list of current council, corand financial relationship, click	icant or in the subject property are req by Section 11-350 of the Zoning Ordir h period prior to the submission of this nning Commission, Board of Zoning Ap must be filled out completely. Do not each person or entity and "None" i mmission and board members, as we here. Relationship as defined by Section 11-350 of the Zoning	uire to disclose any business or nance, existing at the time of this sapplication with any member of opeals or either Boards of ot leave blank. (If there are no n the corresponding fields). ell as the definition of business Member of the Approving Body (i.e. City Council,
an ownership interest in the applinancial relationship, as defined application, or within the12-mont he Alexandria City Council, Plar Architectural Review. All fields relationships please indicated for a list of current council, corand financial relationship, click Name of person or entity	icant or in the subject property are req by Section 11-350 of the Zoning Ordin h period prior to the submission of this ning Commission, Board of Zoning Apmust be filled out completely. Do no each person or entity and "None" immission and board members, as we here. Relationship as defined by	uire to disclose any business or nance, existing at the time of this application with any member of opeals or either Boards of ot leave blank. (If there are no n the corresponding fields). ell as the definition of business Member of the Approving
an ownership interest in the applinancial relationship, as defined application, or within the12-mont the Alexandria City Council, Plar Architectural Review. All fields relationships please indicated or a list of current council, corand financial relationship, click Name of person or entity	icant or in the subject property are req by Section 11-350 of the Zoning Ordir h period prior to the submission of this nning Commission, Board of Zoning Ap must be filled out completely. Do not each person or entity and "None" i mmission and board members, as we here. Relationship as defined by Section 11-350 of the Zoning	uire to disclose any business or nance, existing at the time of this sapplication with any member of opeals or either Boards of ot leave blank. (If there are no n the corresponding fields). ell as the definition of business Member of the Approving Body (i.e. City Council,
an ownership interest in the applinancial relationship, as defined application, or within the12-mont he Alexandria City Council, Plar Architectural Review. All fields relationships please indicated for a list of current council, corand financial relationship, click Name of person or entity	icant or in the subject property are req by Section 11-350 of the Zoning Ordir h period prior to the submission of this nning Commission, Board of Zoning Ap must be filled out completely. Do not each person or entity and "None" i mmission and board members, as we here. Relationship as defined by Section 11-350 of the Zoning	uire to disclose any business or nance, existing at the time of this sapplication with any member of opeals or either Boards of ot leave blank. (If there are no n the corresponding fields). ell as the definition of business Member of the Approving Body (i.e. City Council,
an ownership interest in the application, or within the12-mont the Alexandria City Council, Plan Architectural Review. All fields relationships please indicated. For a list of current council, council financial relationship, click Name of person or entity	icant or in the subject property are req by Section 11-350 of the Zoning Ordir h period prior to the submission of this nning Commission, Board of Zoning Ap must be filled out completely. Do not each person or entity and "None" i mmission and board members, as we here. Relationship as defined by Section 11-350 of the Zoning	uire to disclose any business or nance, existing at the time of this sapplication with any member of opeals or either Boards of ot leave blank. (If there are no n the corresponding fields). ell as the definition of business Member of the Approving Body (i.e. City Council,
an ownership interest in the application, or within the12-mont application, or within the12-mont he Alexandria City Council, Plar Architectural Review. All fields relationships please indicated for a list of current council, corand financial relationship, click Name of person or entity	icant or in the subject property are req by Section 11-350 of the Zoning Ordir h period prior to the submission of this ning Commission, Board of Zoning Ap must be filled out completely. Do not each person or entity and "None" i mmission and board members, as we here. Relationship as defined by Section 11-350 of the Zoning Ordinance	uire to disclose any business or nance, existing at the time of this sapplication with any member of opeals or either Boards of teave blank. (If there are no n the corresponding fields). ell as the definition of business Member of the Approving Body (i.e. City Council, Planning Commission, etc.)
an ownership interest in the applinancial relationship, as defined application, or within the12-mont he Alexandria City Council, Plar Architectural Review. All fields relationships please indicated for a list of current council, corand financial relationship, click Name of person or entity	icant or in the subject property are req by Section 11-350 of the Zoning Ordir h period prior to the submission of this nning Commission, Board of Zoning Ap must be filled out completely. Do not each person or entity and "None" i mmission and board members, as we here. Relationship as defined by Section 11-350 of the Zoning	uire to disclose any business or nance, existing at the time of this application with any member of opeals or either Boards of at leave blank. (If there are no nathe corresponding fields). Ell as the definition of business Member of the Approving Body (i.e. City Council, Planning Commission, etc.) 1-350 that arise after the filing of
an ownership interest in the application, or within the 12-mont he Alexandria City Council, Plar Architectural Review. All fields relationships please indicated or a list of current council, corand financial relationship, click Name of person or entity	icant or in the subject property are req by Section 11-350 of the Zoning Ordin h period prior to the submission of this ning Commission, Board of Zoning Ap must be filled out completely. Do not each person or entity and "None" i mmission and board members, as we here. Relationship as defined by Section 11-350 of the Zoning Ordinance cionships of the type described in Sec. 1 public hearing must be disclosed prior to	uire to disclose any business or nance, existing at the time of this application with any member of opeals or either Boards of at leave blank. (If there are no n the corresponding fields). ell as the definition of business Member of the Approving Body (i.e. City Council, Planning Commission, etc.) 1-350 that arise after the filing of o the public hearings.
an ownership interest in the application or within the 12-mont the Alexandria City Council, Plar Architectural Review. All fields relationships please indicated for a list of current council, corend financial relationship, click Name of person or entity. NOTE: Business or financial relationship application and before each place.	icant or in the subject property are req by Section 11-350 of the Zoning Ordir h period prior to the submission of this nning Commission, Board of Zoning Ap must be filled out completely. Do not each person or entity and "None" i mmission and board members, as we here. Relationship as defined by Section 11-350 of the Zoning Ordinance ionships of the type described in Sec. 1 bublic hearing must be disclosed prior te	uire to disclose any business or nance, existing at the time of this application with any member of opeals or either Boards of at leave blank. (If there are no n the corresponding fields). ell as the definition of business Member of the Approving Body (i.e. City Council, Planning Commission, etc.) 1-350 that arise after the filing of o the public hearings.
an ownership interest in the application, or within the 12-mont the Alexandria City Council, Plar Architectural Review. All fields relationships please indicated for a list of current council, corend financial relationship, click Name of person or entity. NOTE: Business or financial relationship application and before each part of the application provided above the information provided above the council relationship application and before above the information provided above the council relationship application and before above the information provided above the council relationship application and before above the application provided above the council relationship application and before above the application provided above the council relationship application and before above the application provided above the council relationship application and before above the application and	icant or in the subject property are req by Section 11-350 of the Zoning Ordin h period prior to the submission of this nning Commission, Board of Zoning Ap must be filled out completely. Do not each person or entity and "None" i mmission and board members, as we here. Relationship as defined by Section 11-350 of the Zoning Ordinance ionships of the type described in Sec. 1 bublic hearing must be disclosed prior to eart's authorized agent, I hereby att we is true and correct.	uire to disclose any business or nance, existing at the time of this application with any member of opeals or either Boards of at leave blank. (If there are no n the corresponding fields). Ell as the definition of business Member of the Approving Body (i.e. City Council, Planning Commission, etc.) 1-350 that arise after the filing of o the public hearings. est to the best of my ability that
an ownership interest in the application or within the 12-mont the Alexandria City Council, Plar Architectural Review. All fields relationships please indicated For a list of current council, corend financial relationship, click Name of person or entity. NOTE: Business or financial relationship application and before each place.	icant or in the subject property are req by Section 11-350 of the Zoning Ordin h period prior to the submission of this nning Commission, Board of Zoning Ap must be filled out completely. Do not each person or entity and "None" i mmission and board members, as we here. Relationship as defined by Section 11-350 of the Zoning Ordinance ionships of the type described in Sec. 1 bublic hearing must be disclosed prior to eart's authorized agent, I hereby att we is true and correct.	uire to disclose any business or nance, existing at the time of this application with any member of opeals or either Boards of at leave blank. (If there are no n the corresponding fields). ell as the definition of business Member of the Approving Body (i.e. City Council, Planning Commission, etc.) 1-350 that arise after the filing of o the public hearings.

January 25, 2021

Inova Health Care Services is the 100% owner of Inova Alexandria Hospital. Inova Health System Foundation appoints the board of Inova Health Care Services Inova Health System Foundation is a non-stock, non-profit corporation.

Inova Health Care Services
Agents:
J. Stephen Jones
Stephan Motew
Alice Pope
John F. Gaul
Jennifer W. Siciliano
Michael Forehand
H. Thomas McDuffie
Johnny F. Weaver
Stacy Bell
Dominic J. Bonaiuto
Melissa Riddy





CURVE	RADIUS	LENGTH	DELTA	TANGENT	BEARING	CHORD
C1	2835.00'	105.54'	2°07'58"	52.78'	N 00°28'25" W	105.53'
C2	25.00'	32.17'	73°43'42"	18.75'	S 35°54'24" E	30.00'
C3	385.00'	227.65'	33°52'44"	117.26'	S 15°59'39" E	224.35'
C4	565.00'	408.58'	41°26'00"	213.68'	S 12°13'00" E	399.74'
C5	635.00'	136.87'	12°20'59"	68.70'	S 02°19'31" W	136.61'
C6	25.00'	46.37'	106°16'20"	33.34'	N 54°05'00" E	40.00'
C7	2970.00'	298.78'	5°45'50"	149.52'	S 69°53'20" E	298.65'
C8	565.00'	121.90'	12°21'43"	61.19'	N 02°19'10" E	121.67'
C9	635.00'	459.21'	41°26'02"	240.16'	N 12°13'00" W	449.27'
C10	315 00'	186 15'	33°51'33"	95 88'	N 16°00'15" W	183 45'

LINE	BEARING	DISTANCE
L1	S 00°56'43" W	48.32'
L2	S 32°56'00" E	40.76'
L3	N 00°56'50" E	13.19'
L4	S 72°46'15" E	33.86'
L5	N 66°36'15" W	37.34'
L6	N 32°56'00" W	40.76'
L7	S 03°51'00" E	1.91'

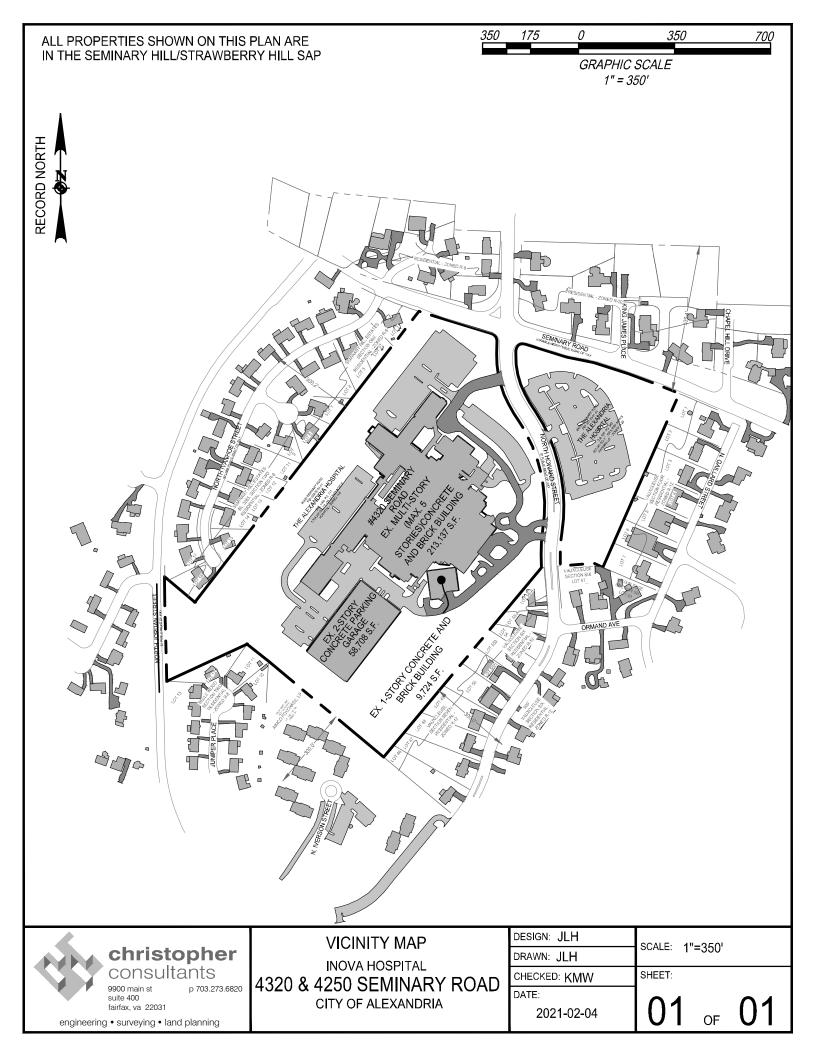
- WITHIN THE EXISTING SCENIC OPEN SPACE EASEMENT.
- 1.) CONTOUR INTERVALS = 2'



fairfax, va 22031 engineering • surveying • land planning

METES AND BOUNDS MAP **INOVA HOSPITAL** 4320 & 4250 SEMINARY ROAD CITY OF ALEXANDRIA

SCALE: 1"=250'
SCALE. =250
SHEET:
04 04
01 of 01





Description of
East Parcel
Being
Tax Map Parcel #031.03-01-16
The Alexandria Hospital
Deed Book 647, Page 345
City of Alexandria, Virginia
February 1, 2021

- Beginning at a point on the southerly right-of-way line of Seminary Road, a variable width public right of way, said point being a corner common with Lot 1, Vauxcleuse, Section 4, and said point being the northeast corner of the herein described property;
- Thence, departing the southerly right of way line of Seminary Road and with the westerly line of said Vauxcleuse, Section 4, S 23°44′30″ W a distance of 691.62 feet to a point in the northerly line of Lot 57, Section 6, Vauxcleuse;
- Thence, departing Vauxcleuse, Section 4 and with said Lot 57 the following 2 (two) courses and distances:
 - 1. N 66°36'15" W a distance of 37.34 feet to a point;
 - 2. S 85°27′40″ W a distance of 120.98 feet to a point in the easterly right of way line of North Howard Street, a 60 foot wide public right of way;
- Thence, departing Vauxcleuse, Section 6, Lot 57, and with said right of way line of North Howard Street, 121.90 feet along the arc of a curve to the right having a radius of 565.00 feet, a delta of 12°21′43′, a chord bearing of N 02°19′10″ E, and a chord distance of 121.67 feet to a point;
- Thence, 459.21 feet along the arc of a curve to the left having a radius of 635.00 feet, a delta of 41°26′02″, a chord bearing of N 12°13′00″ W, and a chord distance of 449.27 feet to a point;
- Thence, N 32°56′00″ W a distance of 40.76 feet to a point;
- Thence, 186.15 feet along the arc of a curve to the right having a radius of 315.00 feet, a delta of 33°51′33″, a chord bearing of N 16°00′15″ W, and a chord distance of 183.45 feet to a point;
- Thence, N 00°56′50" E a distance of 13.19 feet to a point;
- Thence, 46.37 feet along the arc of a curve to the right having a radius of 25.00 feet, a delta of 106°16′20″, a chord bearing of N54°05′00″ E, and a chord distance of 40.00′ to a point in the southerly right of way line of the aforementioned Seminary Road;
- Thence, departing the easterly right of way line of North Howard Street and with said right of way line of Seminary Road the following 3 (three) courses and distances:
 - 1. S 72°46′15" E a distance of 160.02 feet to a point;


fairfax, va | manassas, va | leesburg, va | warrenton, va | richmond, va | lanham, md

Alexandria Hospital East Parcel February 1, 2021 Page 2

- 2. S 78°30′50″ E a distance of 100.00 feet to a point;
- 3. S 72°46′15" E a distance of 33.86 feet to a point;

Thence, 298.78 feet along the arc of a curve to the right having a radius of 2,970.00 feet, a delta of 05°45′50″, a chord bearing of S 69°53′20″ E, and a chord distance of 298.65 feet to the point of beginning.

Containing 257,383 square feet, or 5.9087 acres.





Description of West Parcel Being Tax Parcel #039.02-04-11 The Alexandria Hospital Deed Book 1166, Page 777 City of Alexandria, Virginia February 1, 2021

- Beginning at a point in the southerly right of way line of Seminary Road, a variable width public right-ofway, said point being a corner common with Lot 1, Section 1, Seminary Hills Estates, and said point being the northwest corner of the herein described property,
- Thence, with the said right of way line of Seminary Road, S 72°46'15" Fa distance of 278.54 feet to a point on the westerly right of way line of North Howard Street, a 70 foot wide public right of way.
- Thence, departing the southerly right of way line of Seminary Road and with the said westerly right of way line of North Howard Street, 32.17 feet along the arc of a curve to the right having a radius of 25.00 feet, a delta of 73°43'42", a chord bearing of S 35°54'24" E and a chord distance of 30.00 feet to a point;
- Thence, S 00°56'43" W a distance of 48.32 feet to a point.
- Thence, 227.65 feet along the arc of a curve to the left having a radius of 385.00 feet, a delta of 33°52'44", a chord bearing of S 15 59'39" E and a chord distance of 224.35 feet to a point;
- Thence, S 32°56'00" E a distance of 40.76 feet to a point;
- Thence, 408.58 feet along the arc of a curve to the right having a radius of 565.00 feet, a delta of 41°26'00", a chord bearing of S 12°13'00" E and a chord distance of 399.74 feet to a point;
- Thence, 136.87 feet along the arc of a curve to the left having a radius of 635.00 feet, a delta of 12°20'59", a chord bearing of S 02°19'31" W and a chord distance of 136.61 feet to a point;
- Thence, S 03°51'00" E a distance of 1.91 feet to a point, a corner common to Lot 56-A, Vauxcleuse, Section 6;
- Thence, with the westerly lines of Vauxcleuse, Sections 6 & 7, S 39°44′00" W a distance of 898.51/feet to a point in the northerly line of the property of Aimco Foxchase, LP;
- Thence, departing Vauxcleuse, Section 7 and with said northerly line of Aimco Foxchase, LP, N 50°16'00 "W a distance of 547.19 feet to a point in the northerly line of Belle Wood, Section 2, Lot 11;

North Parcel Lots 1-3, Block B and Lots 4-12B Block C October 15, 2020 Page 2

Thence, departing Aimco Foxchase and with said Belle Wood, Section 2 the following 2 (two) courses and distances:

- 1. N 51°16'20" W a distance of 99.97 feet to a point;
- 2. S 65°04'00" W a distance of 321.77 feet to a point in the easterly right of way line of North Jordan Street, a 60 foot wide public right of way;

Thence, departing Belle Wood, Section 2 and with the said right of way line of North Jordan Street N 01°32′24″ W a distance of 275.68 to a point;

Thence, 105.54 feet along the arc of a curve to the right having a radius of 2,835.00 feet, a delta of 02°07′58″, a chord bearing of N 00°28′25″ W and a chord distance of 105.53 feet to a point, a corner common with Lot 17, Block 3285, Section 2, Seminary Hill Estates;

Thence, continuing with North Jordan Street, and thence with Block 3285, Section 2, Seminary Hill Estates, and thence with Seminary Hill Estates, Section 1, the following 2 (two) courses:

- 1. S 49°48′08" E a distance of 144.42 feet to a point;
- 2. N 37°36′27" E a distance of 1,338.64 feet to the point of beginning.

Containing 1,204,255 square feet, or 27.6459 acres, more or less.